Research Article



Climate, political economy and agriculture in first and second millennia AD Anatolia

John M. Marston^{1,2,*} ^(b) & Lorenzo Castellano^{3,4,5} ^(b)

¹ Archaeology Program, Boston University, USA

- ² Department of Anthropology, Boston University, USA
- ³ Department of Anthropology, New York University, USA
- ⁴ Institute for the Study of the Ancient World, New York University, USA
- ⁵ Cotsen Institute of Archaeology, University of California, Los Angeles, USA

* Author for correspondence 🗷 marston@bu.edu



Written accounts suggest there were major changes in agricultural practices in Anatolia as the region switched between Roman, Byzantine, Arab and Turkic control, yet archaeological evidence of these changes is offered only on a site-by-site basis. This article presents the first synthesis of archaeobotanical, palynological and zooarchaeological evidence for changes in plant and animal husbandry in Anatolia through the first and second millennia AD. Available data indicate a minimal role of climate change in agricultural shifts but offer evidence for substantial changes towards short-term-return agricultural strategies in response to declining personal security, changing patterns of military provisioning and distinct taxation regimes.

Keywords: Western Asia, Roman, Byzantine, archaeobotany, zooarchaeology, pollen, arboriculture, risk management

Introduction

Anatolia has been a centre of research into agricultural origins and development for more than a century, yet most of these studies focus on the earliest periods of agricultural development: from the Neolithic (*c.* 9700–5400 BC) through the origins of urban centres and territorial states during the Bronze Age (*c.* 3000–1200 BC) (Marston & Castellano 2021). Much

Received: 2 March 2024; Revised: 28 July 2024; Accepted: 3 October 2024

[©] The Author(s), 2025. Published by Cambridge University Press on behalf of Antiquity Publications Ltd. This is an Open Access article, distributed under the terms of the Creative Commons Attribution-NonCommercial-ShareAlike licence (https://creativecommons.org/licenses/by-nc-sa/4.0/), which permits non-commercial re-use, distribution, and reproduction in any medium, provided the same Creative Commons licence is included and the original work is properly cited. The written permission of Cambridge University Press must be obtained for commercial re-use.

less attention is directed towards the development of agricultural economies under later states and empires, especially the Roman, Byzantine and early Islamic polities of the first and second millennia AD, obscuring the substantial changes in agricultural practices during these periods that are indicated in historical documents (e.g. Watson 1983; Blouin 2014; Hollander 2018). While recent archaeobotanical synthesis across Anatolia (Marston & Castellano 2021) offers a regional view of agricultural change, it is only a partial perspective, focused on crop production. To address agricultural and landscape change, it is necessary to relate archaeobotanical records with faunal evidence, to identify animal husbandry strategies, and with vegetation history, to identify patterns of land clearance or abandonment. Together, these datasets address enduring questions that originate in the archaeological, historical and palaeoenvironmental literature of this period. In this study, we bring together archaeobotanical, palynological and zooarchaeological evidence for the first time to address three key agricultural lacunae in understanding the climate and political economy of this period.

The first surrounds the extent to which climatic change, most notably the Roman Warm Period (RWP; *c*. 200 BC–AD 200), Late Antique Little Ice Age (LALIA; *c*. AD 500–800) and Medieval Climate Anomaly (MCA; *c*. AD 900–1350), affected agricultural production across Anatolia, with the understanding that Anatolia is climatically and phytogeographically diverse and that both climate and ecological responses to climate vary on a regional basis (Büntgen *et al.* 2016; Izdebski *et al.* 2016; Haldon 2018; Roberts 2018). The second relates to the effect of Arab incursions into Byzantine Anatolia beginning in the seventh century AD, which led to the depopulation of areas of eastern and central Anatolia (Izdebski 2013; Roberts 2018). Whether this depopulation represents a change only in settlement patterns or also a shift in agricultural practices on a regional scale remains unresolved. The final lacuna concerns how Roman and Byzantine agricultural economies differed from those of succeeding Islamic states, and how changes in political economy and state finance strategies affected the practices of farmers at the level of individual communities (Marston 2012; Izdebski 2015).

Anatolia in the first and early second millennia AD

This study focuses on the more than 1500-year period between the establishment of Roman administration across Anatolia, *c*. 50 BC, through the consolidation of the Ottoman Empire following the conquest of Constantinople, *c*. AD 1450. We divide this period by historical events into the Roman period (first century BC to mid-fourth century AD); Early Byzantine (mid-fourth to mid-ninth centuries AD), when political authority shifted from Rome to Constantinople; Middle Byzantine (mid-ninth to early thirteenth centuries AD), from the end of Iconoclasm to the sack of Constantinople by the fourth Crusade; the Late Byzantine/Turkic (early thirteenth century to 1450 AD), when the Seljuk, Turkic beylik and Ottoman polities controlled the majority of Anatolia; and the consolidation of all of Anatolia under Ottoman rule (post-1450 AD). This chronology attempts, as far as possible, to match the site-specific strata and pottery-based chronologies used to date the assemblages studied, but is necessarily imprecise, given the distinct phasing of each site considered. We refer to more specific site-based chronologies when better temporal resolution is needed.

The extent and impetus behind settlement pattern changes during the second half of the first millennium AD remains a conundrum. Settlement surveys document sharp declines in settlement density across Anatolia, from Cappadocia (Allcock & Roberts 2014) to southwestern (Haldon *et al.* 2014) and northern Anatolia (Izdebski 2012). Pollen sequences also record a cessation of arboriculture and a decline in cereal agriculture around the same time (Roberts 2018). Although both climatic cooling and the Justinianic Plague are likely to have reduced rural populations beginning in the mid-sixth century (Newfield *et al.* 2024), both have been rejected as a sufficient explanation for this large-scale shift (Haldon 2018; Roberts 2018), even at a regional scale (Jacobson *et al.* 2022). Instead, the decline in personal security resulting from Arab raids into Anatolia in the seventh century, and consequent economic reorganisation and intensification of Byzantine agriculture elsewhere, appears to have been the primary driver of regional-scale rural population decline (Izdebski 2013).

The shift in rural lifeways that accompanied these changes was substantial. From the Middle Byzantine period, distinct trajectories of agricultural intensification and decline are evident at a sub-regional scale (Eastwood *et al.* 2009; Allcock 2017; Castellano 2021). The end of the seventh century also saw a major Byzantine tax reform that emphasised grain and livestock production alongside the reorganisation of military garrisons to place them closer to regional resource bases and enable more direct regional provisioning of those units under their own management (Haldon 2018: 203).

Such diversity of agricultural practices was enabled, and in some cases perhaps required, by the diversity of landscapes across Anatolia, with its complex topography and resultant variation in rainfall, temperature, hydrology and pedology. This level of geographic variation dictated the possible locations of certain agricultural practices, with frost-sensitive crops, such as olive, generally restricted to the Mediterranean climatic zones of Anatolia except during particular climatic periods (England *et al.* 2021). The viability of extensive viticulture on the Anatolian plateau has also been in question, though recently published archaeobotanical remains from Kınık Höyük demonstrate large-scale grape cultivation since at least the Achaemenid period (*c.* 540–330 BC) (Castellano 2023). Climate change affected agricultural potential over time, expanding or contracting the geographic range of crops and cultivation strategies alike (Finné *et al.* 2011). For an overview of the climatic history of Late Holocene Anatolia, we refer the reader to published reviews (e.g. Labuhn *et al.* 2018; Finné *et al.* 2019; Luterbacher *et al.* 2024) and to a summary provided in the online supplementary material (OSM).

Methods and datasets

Our analysis is built on three synthetic datasets of archaeobotanical macroremains, zooarchaeological evidence and pollen from sediment cores (Figure 1). The archaeobotanical data were assembled through a systematic review of publicly available, original, quantitative or semi-quantitative archaeological publications from the Roman through Ottoman periods, including previous syntheses by Marston and Castellano (2021, 2023). Zooarchaeological records are based on a systematic review of published literature, with data drawn from original publications. Pollen records were retrieved from the European Pollen Database (EPD) for

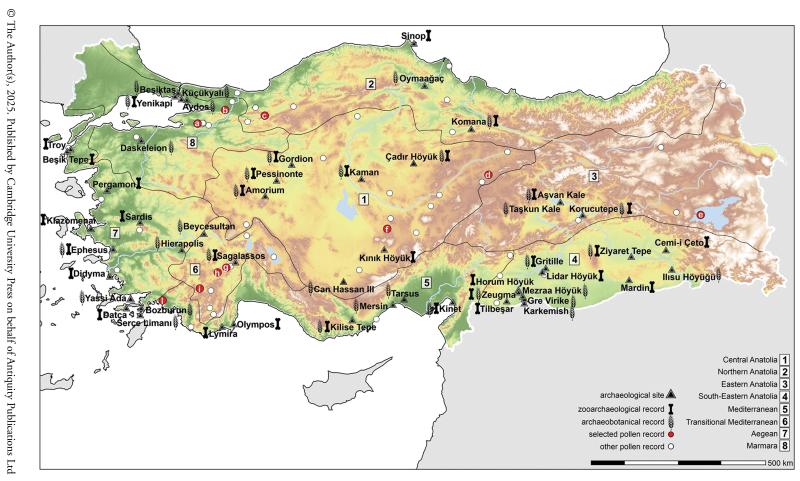


Figure 1. Roman to Ottoman period sites producing data used in this study. Further information on each site is provided in the OSM. Letters denote locations of pollen cores described in Figure 4 (figure by authors).

4

maximum comparability and accuracy, although some pollen records not in this database contribute to this discussion (e.g. those discussed by Roberts 2018; Woodbridge *et al.* 2019; see also Table S2) and are mentioned in the text where relevant.

We standardise botanical names for crops following Zohary and colleagues (2012), with cereals following the *Flora of Turkey* (Davis 1985). We reduced the level of taxonomic identification to crop types rather than varietals or to the genus or (sub-)family level for uncertain identifications. We excluded all non-economic taxa, tuber and parenchyma fragments, and other non-carpological remains save crop chaff and nutshell. Raw counts were recorded for each period from each site. We performed both simple numerical analyses and multivariate analysis following standard practices (see OSM).

Zooarchaeological data are reduced to common taxonomic categories following the same principles above. We include only definitely identified remains of domesticated animals, excluding broader categories (e.g. 'large mammal'). We calculated relative percentages among domesticated animals based on bone counts (number of identified specimens, NISP) as reported in the original publications.

Palynological data available in the EPD includes 36 cores from Anatolia; of these, only ten have sufficient resolution of sampling and absolute dates associated with the years AD 1–2000. Samples were grouped into 200-year bins and reported as relative percentages calculated against the terrestrial pollen sum. Full detail on the datasets included and analytical methods are provided in the OSM.

Results

Annual field crops

Several trends are seen across space and time in the cereal and pulse macroremains data (Figures 2 & 3). In the Roman and Early Byzantine periods free-threshing wheat and barley are the primary cereals cultivated, in proportions of roughly 1:1 to 2:1, but in the Middle Byzantine free-threshing wheat becomes much more dominant. This trend continues into the Late Byzantine period in the Marmara region, while most sites in central, eastern and south-eastern Anatolia are now dominated by barley. Only single sites feature other cereals as primary cultivars; millets are the most common secondary crop, with rye also evident in the archaeobotanical record at a handful of sites and in low percentages in pollen records from the Early Byzantine onwards (Figures 2 & 4). Pulses, in contrast, are much less numerous than cereals at nearly every site, and entirely absent from shipwreck contexts. Lentil and bitter vetch are the most common pulses found, with pea and grass pea also relatively widespread, particularly post-1450. Fava bean and chickpea are less common but when found often appear in large concentrations.

Perennials and arboriculture

Macroremains of fruit and nuts are common and numerous at all shipwreck sites and many terrestrial sites dating from the Roman through Middle Byzantine periods (Figure 5). Grape and fig, and to a lesser extent olive, are the most numerous and widespread fruit remains. All other taxa are present only in small numbers and typically as part of taxonomically diverse

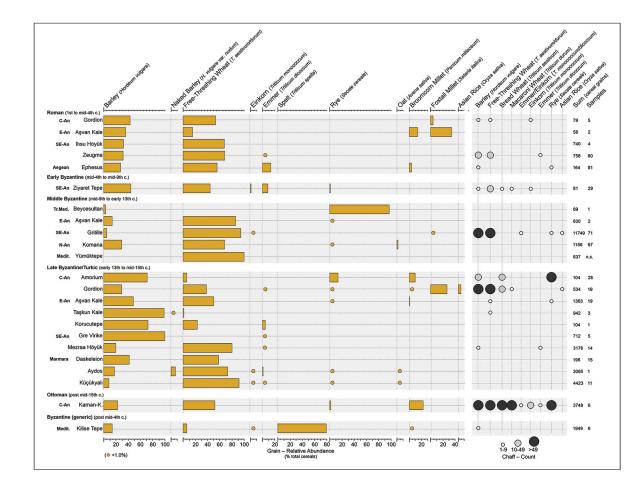


Figure 2. Relative abundance of cereals calculated using the total of cereal caryopses as sum; identifications at the genus level or higher are excluded. Chaff is presented semi-quantitatively; n.s. = not stated. Only sites with at least 50 cereal caryopses are included (figure by authors).

0

The Author(s), 2025. Published by Cambridge University

Press on behalf of Antiquity Publications Ltd

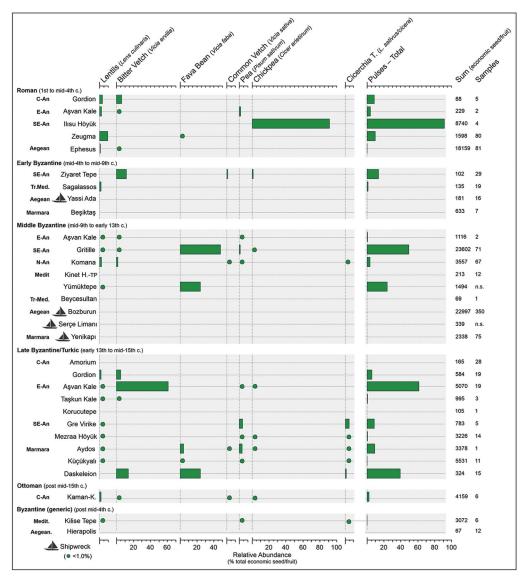


Figure 3. Relative abundance of pulses calculated out of the total of all economic seed and fruit remains identified to the species level; n.s. = not stated. Only sites with at least 50 crop seeds are included (figure by authors).

assemblages. Late period sites have fewer fruit remains than earlier periods, with grape the most common. Central and eastern Anatolian sites have fewer fruit remains than other regions, with only grape and fig usually present, while olive is found exclusively in Mediterranean climate regions, save one site in south-eastern Anatolia. Palynological data (Figure 6) support this distribution of olive, with Roman cultivation of olive extending into the transitional Mediterranean zone around Sagalassos (Bereket in Figure 6; Vermoere *et al.* 2003; Kaniewski *et al.* 2007). The potential cultivation of olive in Cappadocia is discussed by England and colleagues (2008: 1241–42). Note that grape is under-represented in the

 ∞

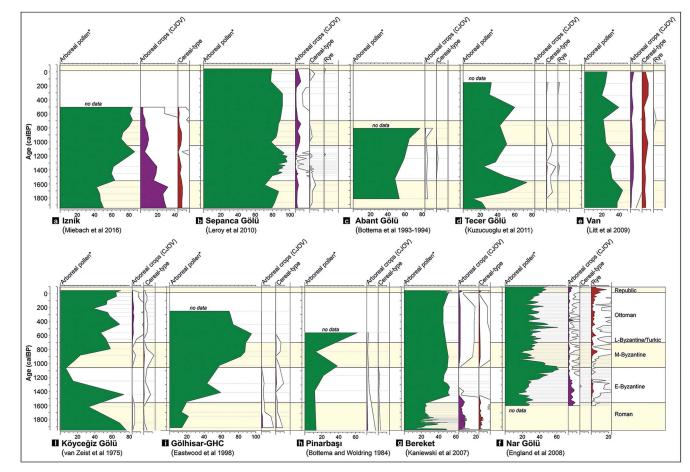


Figure 4. Summary pollen diagrams for 10 cores covering the past 2000 years (see Figure 1 for locations); horizontal axis is percentage of total pollen sum; CJOV = sum of Castanea, Juglans, Olea and Vitis (chestnut, walnut, olive and grape); Arboreal Pollen* = total of the arboreal pollen excluding CJOV. Chronology in calibrated years before 1950 (BP) (figure by authors).

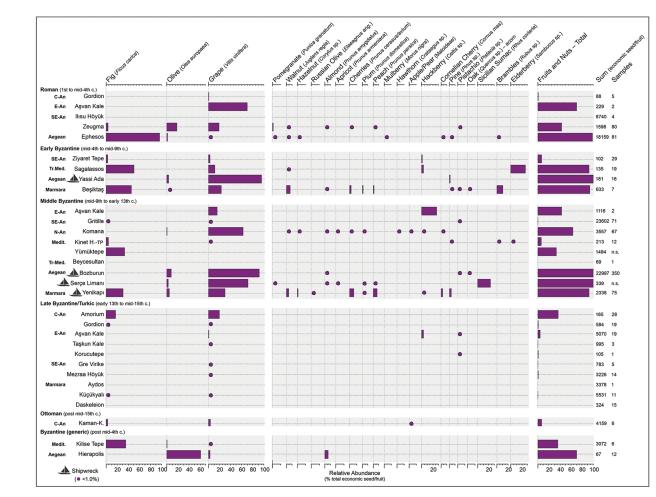


Figure 5. Relative abundance of fruit and nut taxa calculated using the total of all economic seed and fruit remains identified to the species level as sum (only sites with at least 50 total crop seeds are included; n.s. = not stated) (figure by authors).

Author(s), 2025. Published by Cambridge University Press on behalf of Antiquity Publications Ltd

0

The

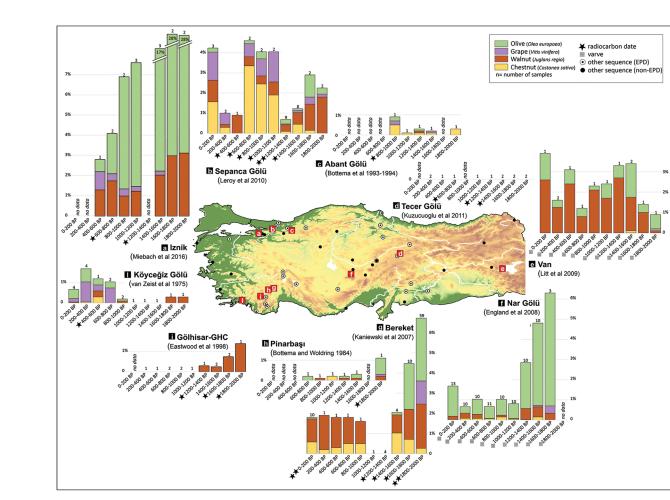


Figure 6. Palynological data for cultivated, or potentially cultivated, perennial fruit and nut taxa. Chronology is provided as calibrated years before 1950 (BP) (figure by authors).

0

The Author(s),

2025. Published by Cambridge University

Press on behalf of Antiquity Publications Ltd

palynological record, so not directly comparable with olive, and fig does not disperse pollen, so is absent from Figures 4 and 6.

Multivariate analysis of botanical remains

We conducted multivariate analysis of the archaeobotanical dataset of economic taxa using principal component analysis (PCA) (Figure 7). The first axis (PC1) of the PCA can be read as distinguishing fruit-rich samples (positive values) from grain-rich samples (negative values). PC2 distinguishes samples rich in free-threshing wheat (positive values) from those with more barley (negative values); it also separates circum-Mediterranean regions (positive values) from central, northern, eastern and south-eastern sites (zero and negative values). Chronological patterning is less distinct, but assemblages with high positive or

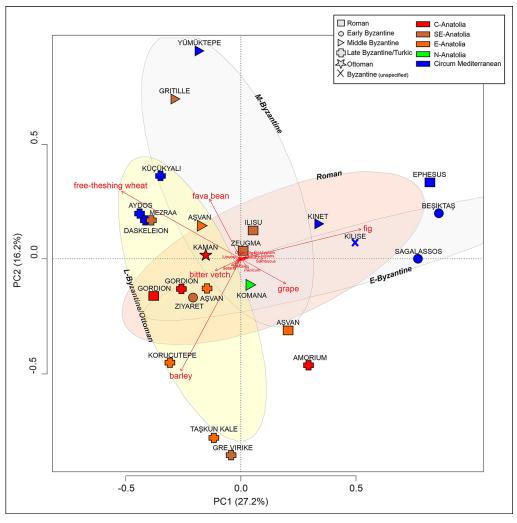


Figure 7. Principal component analysis of archaeobotanical assemblages (figure by authors).

negative PC2 values (all with negative PC1 values), dominated by free-threshing wheat or barley, respectively, date to the Middle Byzantine period or later.

Animal husbandry

Domesticated faunal assemblages are dominated, as expected, by four taxa: sheep, goats, cattle and pigs (Figure 8). Domestic fowl and equids form important parts of the animal economy at some sites but are absent or nearly so at others. The highest frequency of cattle and pigs occurs during the Roman and Early Byzantine periods; caprines become more uniformly the most common taxon during the Middle and Late Byzantine periods, and into the Ottoman. In these three later periods, pigs become notably less common, with Mardin entirely devoid of pig remains and only minimal remains at Kınık Höyük, Aşvan Kale and Korucutepe, all found in central Anatolia and further east (Figures 8 & 9). During these periods, a high proportion of pigs (>20%) is found only at Gritille and Kinet Höyük (Figures 8 & 9). Equids are more common at sites in central, eastern and south-eastern Anatolia than along the Mediterranean or Aegean coasts, where higher proportions of cattle and pigs are present.

Multivariate analysis of faunal remains

A PCA of faunal remains shows a clear dimensionality in the full dataset, with sheep/goat (positive) versus cattle (negative) along the primary axis, and pig (positive) versus equid (negative) providing the secondary axis of variation (Figure 10). Domestic fowl are intermediate to pig and sheep/goat and anticorrelated with cattle. A clear chronological trend is evident in the data, with the Roman and Early Byzantine periods located in the cattle/pig region of the diagram and most of the Middle and Late Byzantine period sited in the sheep/goat and equid region of the diagram, with the site of Gritille a clear exception.

Diachronic trends and the impact of climate

Many regional trends in plant cultivation and animal husbandry can be explained by climate, including the absence of olive from areas subject to frost and the higher proportion of caprines in drier regions (Figures 6 & 9). Diachronic trends in plant and animal husbandry within regions are more interesting, as they are independent of differences between Anatolian ecoregions. These trends could be related to diachronic climate change, as has been argued for high-elevation olive cultivation during the Roman and Early Byzantine period (Vermoere *et al.* 2003; Kaniewski *et al.* 2007; England *et al.* 2021), corresponding to the RWP (Finné *et al.* 2011; Roberts *et al.* 2018). This climatic amelioration likely extended the altitudinal limit of viable olive cultivation during the earlier first millennium AD (Vermoere *et al.* 2003; Kaniewski *et al.* 2007; Roberts 2018), as shown in the Bereket and probably also the Nar data (Figure 6). The subsequent LALIA, the onset of which is dated at Nar to *c.* AD 460, may have played a role in declining oleiculture in both regions of Anatolia. The RWP may have enabled the agricultural expansion and intensification that supported economic stability during the period of Roman imperial expansion (Bernard *et al.* 2023); while generally higher levels of free-threshing wheat (Figure 2) and olive (Figure 6)

[©] The Author(s), 2025. Published by Cambridge University Press on behalf of Antiquity Publications Ltd

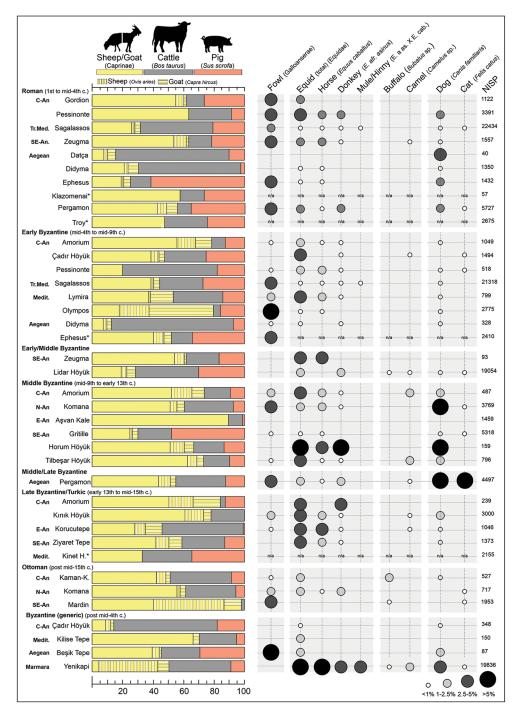


Figure 8. Relative abundance of main domesticated animal taxa (caprine, cattle, pig). Other taxa are indicated with symbol size relative to their frequency among all domesticated animal bones by number of identified specimens (NISP); * = datasets with only partially published data (main domesticates); n/a = data not provided in publication (figure by authors).

14

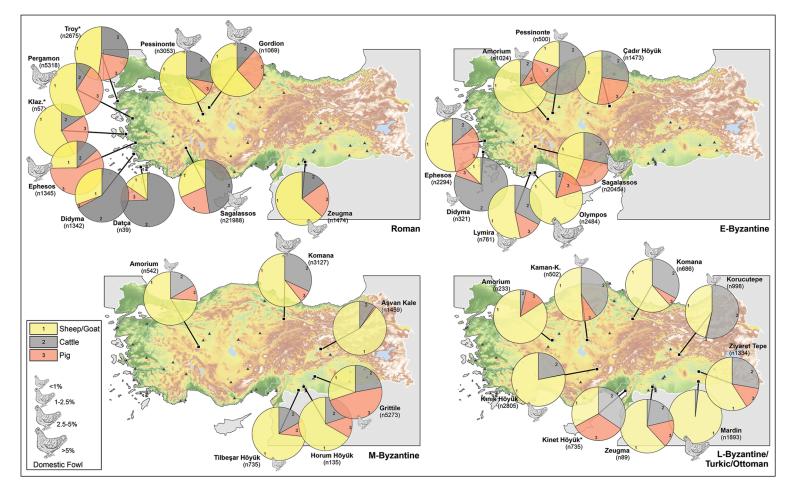


Figure 9. Maps of Anatolia, by period, depicting relative proportions of caprines, cattle and pigs at each site. Domesticated fowl, where recorded, are indicated with size relative to their frequency among all domesticated animal bones by number of identified specimens (NISP). Datasets not attributable to a single chronological period are excluded from the figure; * = datasets with only partially published data (main domesticates) (figure by authors).

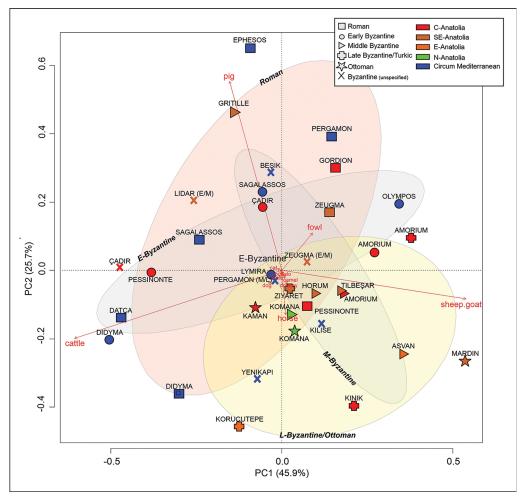


Figure 10. Principal component analysis of faunal assemblages; those with only partially published data (i.e. only sheep/ goat, cattle, pig) are removed from the dataset (figure by authors).

cultivation during the RWP are consistent with this hypothesis, it is not possible to discern the cause of this agricultural expansion from these data.

The most notable diachronic change visible in these data occurs following the Middle Byzantine period when arboriculture is dramatically reduced in both the archaeobotanical and palynological records (Figures 5 & 6). A simultaneous change in cereal cultivation resulted in an increase in barley versus free-threshing wheat farming in every region except the Marmara (Figure 2). The Late Byzantine reduction in arboriculture and wheat cultivation occurred during a period of increasingly humid conditions spanning the tenth–fourteenth centuries that constitutes the MCA (Bradley *et al.* 2016; Xoplaki *et al.* 2016), as documented in the stable isotope records from Nar Gölü and Sofular Cave (Figure S2). As climate change is not aligned with agricultural change during this transition, we agree with earlier assessments (Izdebski *et al.* 2016; Xoplaki *et al.* 2016; Haldon 2018; Roberts 2018;

Roberts *et al.* 2018) that political and economic forces, as well as anthropogenic landscape change, are much more likely the causal variables in the diachronic patterns of change illustrated here. The Late Byzantine period saw distinct political and economic regimes operated in the Marmara region, where the Byzantine Empire held territory until 1453, versus the rest of Anatolia, which was controlled by successive Islamic states over this period. This political disjuncture provides the context for a possible explanation of this observed difference in cereal agriculture between sites in the Marmara and the remainder of Anatolia in the Late Byzantine period, perhaps also visible in the pollen evidence for arboriculture from Sepanca Gölü, İznik and Abant (Figure 6).

Agricultural economies of Roman, Byzantine and Islamic polities

Patterns in the botanical and faunal data suggest that a distinct set of economic processes and agronomic strategies distinguish the Roman and Early Byzantine periods, which show considerable continuity between them, from the Middle Byzantine period. The Late Byzantine period also seems distinct from the trends noted in the Early to Middle Byzantine transition, especially in plant cultivation. What was the cause of these shifts?

An extended debate in the literature has engaged this question, with the two competing hypothesised causal factors being climate and conflict (e.g. Izdebski *et al.* 2016; Haldon 2018; Roberts 2018). It does appear that the RWP supported an expansion of olive cultivation, and possibly arboriculture in general, during the Roman period, a spatial expansion and possible intensification of arboriculture already in progress on a regional scale termed the Beyşehir Occupation Phase (BOP) (Eastwood *et al.* 1998; Roberts 2018). The RWP was relatively dry in central Anatolia, while the subsequent Early Byzantine period saw wetter conditions regionally that were associated with an expansion of rural settlement and agricultural activity, despite probable colder episodes in the sixth and seventh centuries during the LALIA (Büntgen *et al.* 2016; Roberts 2018; Dönmez *et al.* 2021) (Figure S2). Notably, more water-intensive cropping systems were introduced during this period, especially in the Konya plain, indicating an agricultural response to increased water availability (Izdebski *et al.* 2016; 203).

The end of the BOP, however, was not caused by a singular climatic event, but occurred at different times in different areas; in most areas of Anatolia the end corresponds with climatic stability, rather than change (Izdebski 2015; Izdebski *et al.* 2016; Roberts 2018; Woodbridge *et al.* 2019; see also Figure 6). A better correlation with the end of the BOP is the beginning of Arab raids into Anatolia in the late seventh century AD and subsequent reorganisations to both settlement location and agricultural policies in the Byzantine state (Haldon 2016, 2018; Izdebski *et al.* 2016; Roberts 2018). Most scholars (summarised by Roberts 2018) thus now cite economic instability and declining personal security for the end of the BOP, both of which greatly increased the risk associated with investing in delayed-return tree-fruit resources, favouring annual crops or animal herding instead. Yet these conclusions have been based solely on pollen records, without the use of archaeobotanical evidence, which represent different spatial scales and levels of taxonomic distinction in vegetation change, or even zooarchaeological data.

Archaeobotanical data demonstrate a continued importance of arboriculture and viticulture through the Middle Byzantine period in the areas that continued under Byzantine control: the Mediterranean and Aegean coasts, the Marmara region and northern Anatolia. With the exceptions of Amorium (where the mineralisation of seeds presents a distinct taphonomy from other sites; Giorgi 2012), continued viticulture at Aşvan Kale and the presence of figs at Mediterranean Kinet Höyük and Mersin-Yümüktepe, archaeobotanical data do not show evidence for the continued importance of arboriculture in the eastern half of Anatolia, which would have been contested or under Arab control from the Middle Byzantine period onwards. That the archaeobotanical record correlates well with the pollen data (Figure 6, save the continuity in walnut pollen at Van) in showing this decline is a crucial finding, given the natural under-representation of grape and the absence of fig in pollen records; olive cultivation at higher elevations declined earlier, likely due to colder temperatures of the LALIA following the RWP.

We expected that sites in contested areas would emphasise cereal production instead of arboriculture as a lower-risk crop. This does seem to have been the case: our multivariate analysis (Figure 7) places Middle and Late Byzantine assemblages in the area of the PCA plot dominated by cereals. Amorium, as discussed above, and Kinet Höyük, which is dominated by cotton, do provide exceptions, although both do include significant quantities of cereals as well. Roman and Early Byzantine assemblages, in contrast, are all located on the opposite side of the plot, associated with grape and fig, with the exception of two sites in central and south-eastern Anatolia (Gordion and Ziyaret Tepe) that both lie in semi-arid regions where arboriculture would have been challenging and cereals are dominant in every chronological period (Rosenzweig 2014; Marston 2017).

Given the importance of free-threshing wheat as military rations in both the Roman (Bennett 2013; Marston & Miller 2014) and Byzantine Empires (Haldon 2018), it is not surprising that free-threshing wheat is the dominant cereal at Roman and Early Byzantine sites (Figure 3). Its continued dominance in the Middle Byzantine period occurs at sites that remained under Byzantine control, including Asvan Kale (AD 900-1100; Nesbitt et al. 2017), Mersin-Yümüktepe (eleventh-thirteenth centuries AD; Fiorentino et al. 2014) and Komana (eleventh-thirteenth centuries AD; Pişkin & Tatbul 2015). Gritille, which fell under Arab control during this period, is the outlier but most seeds from this site come from crop stores associated with a Crusader garrison (Miller 1998). Looking at the period of Crusader control at Gritille (c. AD 1100-1150), wheat is more numerous than barley, while the reverse is true under Muslim rule. Similarly, pigs were the primary meat source at Crusader Gritille, and at Kinet Höyük during the Late Byzantine, when it was likely also a Crusader settlement (Redford et al. 2001), in marked contrast to contemporaneous Muslim-ruled sites across eastern Anatolia. In the Late Byzantine period, sites in the Marmara region continued to produce free-threshing wheat, while barley was more common in other regions. The emphasis on barley under Arab or Turkic control may reflect a renewed importance of pastoralism, with the barley used for winter fodder, or a return to risk-minimising cultivation methods by favouring a more drought-tolerant crop in drier and colder areas of central and eastern Anatolia.

The zooarchaeological assemblage could lend additional nuance to the interpretation of barley. Unfortunately, zooarchaeological data are not available from any sites in the Aegean

[©] The Author(s), 2025. Published by Cambridge University Press on behalf of Antiquity Publications Ltd

or Marmara in the Middle or Late Byzantine periods (Figure 9). Comparing Roman and Early Byzantine sites in central, eastern and south-eastern Anatolia with assemblages in the Middle and Late periods, when those regions fell under Muslim control, shows a marked decline in both cattle and pigs, but especially the latter, and a proportional increase in caprines and horses. Barley may have been used as horse fodder and/or winter fodder for cattle, sheep and goats.

Conclusions

The Early to Middle Byzantine transition represents a division between two agricultural trajectories. Central and eastern Anatolia, the regions most affected by Arab raids and advancing Turkic states during the Middle Byzantine period, show a dramatic decline in arboriculture following the seventh century AD. In contrast, archaeobotanical and palynological evidence indicates continued arboriculture and viticulture through the Middle Byzantine period in western and northern Anatolia, and parts of Mediterranean and eastern Anatolia, areas that remained under Byzantine control. Notably, pollen records from south-western, western and northern Anatolia all indicate agricultural stability from the Roman through the Middle Byzantine period, confirming the pattern shown by carpological remains. Pollen records from central and eastern Anatolia, in contrast, show a sharp decline in agricultural (and especially arboricultural) signatures as early as the late seventh century AD, evidence that has been used together with regional settlement surveys to infer a rural depopulation of these regions (Izdebski 2013; Roberts 2018).

The Late Byzantine period, when Byzantine control contracted to portions of western Anatolia and the Marmara region, represents another agricultural transition. Archaeobotanical evidence of arboriculture nearly disappears, paralleling pollen evidence. Cereal agriculture also changed dramatically, with only sites in the Marmara region continuing to emphasise wheat cultivation, while barley and millet became more common elsewhere. This implies a change in priorities for cereals, away from human consumption towards animal fodder, presumably within a distinct agricultural economy with different economic incentives for cereal and livestock production. Zooarchaeological evidence refines this picture, with increased proportions of caprines and equids suggesting a more mobile pattern of animal husbandry under Turkic control. The exact political and economic context under which this shift occurred requires further attention in future research, which should also integrate wood charcoal data, providing insights into local-scale changes in arboriculture and landscape clearance (e.g. Castellano 2021; Marston & Vaiglova 2024), amidst additional archaeobotanical publication. This study, however, provides a general framework with which to guide future work in this dynamic period of Anatolian history.

Acknowledgements

We thank the many scholars whose published work forms the basis of the datasets presented here. Palynological data were obtained from the European Pollen Database (EPD) via the Neotoma Paleoecology Database (http://www.neotomadb.org). The work of data contributors, data stewards and the EPD and Neotoma communities is gratefully acknowledged.

Funding statement

This research was partially funded by a Fulbright Scholar award from the Australian-American Fulbright Commission and a New York University Research Catalyst Grant.

Online supplementary material (OSM)

To view supplementary material for this article, please visit https://doi.org/10.15184/aqy. 2024.232 and select the supplementary materials tab.

References

- ALLCOCK, S.L. 2017. Long-term socio-environmental dynamics and adaptive cycles in Cappadocia, Turkey during the Holocene. *Quaternary International* 446: 66–82. https://doi.org/10.1016/j.quaint.2017.06.065
- ALLCOCK, S.L. & N. ROBERTS. 2014. Changes in regional settlement patterns in Cappadocia (central Turkey) since the Neolithic: a combined site survey perspective. *Anatolian Studies* 64: 33–57. https://doi.org/10.1017/S0066154614000040
- BENNETT, J. 2013. Agricultural strategies and the Roman military in central Anatolia during the early imperial period. *OLBA* 21: 315–43.
- BERNARD, S. et al. 2023. An environmental and climate history of the Roman expansion in Italy. Journal of Interdisciplinary History 54: 1–41. https://doi.org/10.1162/jinh_a_01971
- BLOUIN, K. 2014. Triangular landscapes: environment, society, and the state in the Nile Delta under Roman rule. Oxford: Oxford University Press.
- BOTTEMA, S. & H. WOLDRING. 1984. Late Quaternary vegetation and climate of southwestern Turkey. *Palaeohistoria* 26: 123–49.
- BOTTEMA, S., H. WOLDRING & B. AYTUĞ. 1993–1994. Late Quaternary vegetation history of northern Turkey. *Palaeohistoria* 35–36: 13–72.
- BRADLEY, R.S., H. WANNER & H.F. DIAZ. 2016. The medieval quiet period. *The Holocene* 26: 990–93. https://doi.org/10.1177/0959683615622552
- BÜNTGEN, U. *et al.* 2016. Cooling and societal change during the Late Antique Little Ice Age from 536 to around 660 AD. *Nature Geoscience* 9: 231–36. https://doi.org/10.1038/ngeo2652
- CASTELIANO, L. 2021. A new anthracological sequence from Niğde-Kınık Höyük (Turkey): woodland vegetation and arboriculture in southern Cappadocia from the Late Bronze Age to the Ottoman Period. *Archaeological and Anthropological Sciences* 13. https://doi.org/10.1007/s12520-021-01284-6

- 2023. Grapes and wine in pre-Roman Anatolia: evidence of large-scale viticulture from southern Cappadocia, the land of the storm-god of the vineyard. *Journal of Near Eastern Studies* 82: 171–96. https://doi.org/10.1086/727281
- DAVIS, P.H. 1985. *Flora of Turkey and the East Aegean Islands*. Volume 9. Edinburgh: Edinburgh University Press.
- DÖNMEZ, E.O. *et al.* 2021. Vegetation record of the last three millennia in central Anatolia: archaeological and palaeoclimatic insights from Mogan Lake (Ankara, Turkey). *Quaternary Science Reviews* 262. https://doi.org/10.1016/j.quascirev.2021. 106973
- EASTWOOD, W.J., N. ROBERTS & H.F. LAMB. 1998. Paleoecological and archaeological evidence for human occupance in southwest Turkey: the Beyşehir Occupation Phase. *Anatolian Studies* 48: 69–86. https://doi.org/10.2307/3643048
- EASTWOOD, W., O. GÜMÜŞÇÜ, H. YIĞITBAŞIOĞLU,
 J.F. HALDON, A. ENGLAND, T. VORDERSTRASSE &
 J. ROODENBERG. 2009. Integrating
 palaeoecological and archaeo-historical records:
 land use and landscape change in Cappadocia
 (central Turkey) since late Antiquity, in
 T. Vorderstrasse & J. Roodenberg (ed.)
 Archaeology of the countryside in medieval Anatolia:
 45–69. Leiden: Nederlands Instituut voor het
 Nabije Oosten.
- ENGLAND, A., W.J. EASTWOOD, C.N. ROBERTS, R. TURNER & J.F. HALDON. 2008. Historical landscape change in Cappadocia (central Turkey): a palaeoecological investigation of annually laminated sediments from Nar Lake. *The Holocene* 18: 1229–45. https://doi.org/10.1177/0959683608096598
- ENGLAND, J., H. ELTON, A. HADLAND, C.E.N. ŞENKUL, P. FREE & W.J. EASTWOOD. 2021. Olive cultivation at high altitudes in
- © The Author(s), 2025. Published by Cambridge University Press on behalf of Antiquity Publications Ltd

Anatolia: exploiting micro-localities in ancient Asia Minor, in C. Roosevelt & J. Haldon (ed.) *Winds of change: environment and society in Anatolia*: 219–28. Istanbul: Koç University Press.

- FINNÉ, M., K. HOLMGREN, H.S. SUNDQVIST, E. WEIBERG & M. LINDBLOM. 2011. Climate in the eastern Mediterranean, and adjacent regions, during the past 6000 years – a review. *Journal of Archaeological Science* 38: 3153–73. https://doi.org/10.1016/j.jas.2011.05.007
- FINNÉ, M., J. WOODBRIDGE, I. LABUHN & C.N. ROBERTS. 2019. Holocene hydro-climatic variability in the Mediterranean: a synthetic multi-proxy reconstruction. *The Holocene* 29: 847–63.

https://doi.org/10.1177/0959683619826634

- FIORENTINO, G., M. PRIMAVERA & V. CARACUTA.
 2014. Archaeobotanical analysis at Mersin-Yumuktepe: food habits from Neolithic to medieval period, in L. Milano (ed.) *Paleonutrition and food practices in the Ancient Near East: towards a multidisciplinary approach*: 85–94. Padova: Sargon Editrice e Libreria.
- GIORGI, J. 2012. The plant remains, in C.S. Lightfoot & E.A. Ivison (ed.) *Amorium reports 3: the lower city enclosure: finds reports and technical studies:* 395–418. Istanbul: Ege.
- HALDON, J. 2016. The empire that would not die: the paradox of eastern Roman survival, 640–740. Cambridge (MA): Harvard University Press.
- 2018. Some thoughts on climate change, local environment, and grain production in Byzantine northern Anatolia, in A. Izdebski & M. Mulryan (ed.) *Environment and society in the Long Late Antiquity* (Late Antique Archaeology 12): 200–206. Leiden: Brill.

https://doi.org/10.1163/9789004392083_014

HALDON, J. et al. 2014. The climate and environment of Byzantine Anatolia: integrating science, history, and archaeology. Journal of Interdisciplinary History 45: 113–61. https://doi.org/10.1162/JINH_a_00682

HOLLANDER, D.B. 2018. *Farmers and agriculture in the Roman economy*. London: Routledge.

- IZDEBSKI, A. 2012. The changing landscapes of Byzantine northern Anatolia. *Archaeologia Bulgarica* 16: 47–66.
- 2013. A rural economy in transition: Asia Minor from Late Antiquity into the Early Middle Ages. Oxford: Oxbow.

2015. The economic expansion of the Anatolian countryside in Late Antiquity: the coast versus inland regions, in L. Lavan (ed.) *Local economies? Production and exchange of inland regions in Late Antiquity* (Late Antique Archaeology 10): 343–76. Leiden: Brill.

https://doi.org/10.1163/22134522-12340036

IZDEBSKI, A., J. PICKETT, N. ROBERTS & T. WALISZEWSKI. 2016. The environmental, archaeological and historical evidence for regional climatic changes and their societal impacts in the Eastern Mediterranean in Late Antiquity. *Quaternary Science Reviews* 136: 189–208.

https://doi.org/10.1016/j.quascirev.2015.07.022

JACOBSON, M.J., J. PICKETT, A.L. GASCOIGNE, D. FLEITMANN & H. ELTON. 2022. Settlement, environment, and climate change in SW Anatolia: dynamics of regional variation and the end of Antiquity. *PLoS ONE* 17.

https://doi.org/10.1371/journal.pone.0270295

- KANIEWSKI, D., E. PAULISSEN, V. DE LAET, K. DOSSCHE & M. WAELKENS. 2007. A high-resolution Late Holocene landscape ecological history inferred from an intramontane basin in the Western Taurus Mountains, Turkey. *Quaternary Science Reviews* 26: 2201–218. https://doi.org/10.1016/j.quascirev.2007.04.015
- KUZUCUOĞLU, C., W. DÖRFLER, S. KUNESCH & F. GOUPILLE. 2011. Mid-to late-Holocene climate change in central Turkey: the Tecer Lake record. *The Holocene* 21: 173–88. https://doi.org/10.1177/0959683610384163
- LABUHN, I., M. FINNÉ, A. IZDEBSKI, N. ROBERTS & J. WOODBRIDGE. 2018. Climatic changes and their impacts in the Mediterranean during the first millennium AD, in A. Izdebski & M. Mulryan (ed.) *Environment and society in the Long Late Antiquity* (Late Antique Archaeology 12): 200–06. Leiden: Brill.

https://doi.org/10.1163/22134522-12340067 LEROY, S.A., M.J. SCHWAB & P.J. COSTA. 2010. Seismic influence on the last 1500-year infill history of Lake Sapanca (North Anatolian Fault, NW Turkey). *Tectonophysics* 486: 15–27. https://doi.org/10.1016/j.tecto.2010.02.005

LITT, T. et al. 2009. 'PALEOVAN', International Continental Scientific Drilling Program (ICDP): site survey results and perspectives. Quaternary Science Reviews 28: 1555–67. https://doi.org/10.1016/j.quascirev.2009.03.002

[©] The Author(s), 2025. Published by Cambridge University Press on behalf of Antiquity Publications Ltd

- LUTERBACHER, J., E. XOPLAKI, A. IZDEBSKI & D. FLEITMANN. 2024. Palaeoclimatology of Byzantine lands (AD 300–1500), in A. Izdebski & J. Preiser-Kapeller (ed.) *A companion to the environmental history of Byzantium*: 27–58. Leiden: Brill.
- MARSTON, J.M. 2012. Agricultural strategies and political economy in ancient Anatolia. *American Journal of Archaeology* 116: 377–403. https://doi.org/10.3764/aja.116.3.0377
- 2017. Agricultural sustainability and environmental change at ancient Gordion. Philadelphia: University of Pennsylvania Museum Press.
- MARSTON, J.M. & L. CASTELLANO. 2021.
 Archaeobotany in Anatolia, in S.R. Steadman & G. McMahon (ed.) *The archaeology of Anatolia, volume 4: recent discoveries (2018–2020)*: 338–54. Cambridge: Cambridge Scholars.
- 2023. Crop introductions and agricultural change in Anatolia during the long first millennium CE. *Vegetation History and Archaeobotany*. Published online 15 May 2023. https://doi.org/10.1007/s00334-023-00919-z
- MARSTON, J.M. & N.F. MILLER. 2014. Intensive agriculture and land use at Roman Gordion, central Turkey. *Vegetation History and Archaeobotany* 23: 761–73.

https://doi.org/10.1007/s00334-014-0467-x

- MARSTON, J.M. & P. VAIGLOVA. 2024. Mapping land use with integrated environmental archaeological datasets. *Archaeological Papers of the American Anthropological Association* 35: 75–83. https://doi.org/10.1111/apaa.12185
- MIEBACH, A., P. NIESTRATH, P. ROESER & T. LITT. 2016. Impacts of climate and humans on the vegetation in northwestern Turkey: palynological insights from Lake İznik since the Last Glacial. *Climate of the Past* 12(2): 575–93. https://doi.org/10.5194/cp-12-575-2016
- MILLER, N.F. 1998. Patterns of agriculture and land use at medieval Gritille, in S. Redford (ed.) *The* archaeology of the frontier in the medieval Near East: excavations at Gritille, Turkey: 211–52.
 Philadelphia: University of Pennsylvania Museum of Archaeology and Anthropology.
- NESBITT, M., J. BATES, G. HILLMAN & S. MITCHELL. 2017. The archaeobotany of Aşvan: environment and cultivation in eastern Anatolia from the Chalcolithic to the medieval period. London: British Institute at Ankara.

- NEWFIELD, T.P. et al. 2024. Proxies for plague? New approaches in studying the causes and consequences of the first plague pandemic, in W. Brandes, H. Reimitz & J. Tannous (ed.) Legal pluralism and social change in Late Antiquity and the Middle Ages: 63–115. Frankfurt am Main: Vittorio Klostermann.
- PIŞKIN, E. & M.N. TATBUL. 2015. Archaeobotany at Komana: Byzantine plant use at a rural cornucopia, in D.B. Erciyas & M.N. Tatbul (ed.) *The medieval settlement at Komana*: 139–66. İstanbul: Ege.
- REDFORD, S., S. IKRAM, E.M. PARR & T. BEACH. 2001. Excavations at medieval Kinet, Turkey: a preliminary report. *Ancient Near Eastern Studies* 38: 58–138.

https://doi.org/10.2143/ANES.38.0.1093

ROBERTS, N. 2018. Revisiting the Beyşehir
Occupation Phase: land-cover change and the rural economy in the eastern Mediterranean during the first millennium AD, in A. Izdebski & M. Mulryan (ed.) *Environment and society in the Long Late Antiquity* (Late Antique Archaeology 12): 53–68. Leiden: Brill.

https://doi.org/10.1163/22134522-12340052

- ROBERTS, N. *et al.* 2018. Not the end of the world? Post-classical decline and recovery in rural Anatolia. *Human Ecology* 46: 305–22. https://doi.org/10.1007/s10745-018-9973-2
- ROSENZWEIG, M.S. 2014. Imperial environments: the politics of agricultural practice at Ziyaret Tepe, Turkey in the first millennium BCE. Unpublished PhD Dissertation, The University of Chicago.
- VAN ZEIST, W., H. WOLDRING & D. STAPERT. 1975. Late quaternary vegetation and climate of southwestern Turkey. *Palaeohistoria* 17: 53–144.
- VERMOERE, M., L. VANHECKE, M. WAELKENS & E. SMETS. 2003. Modern and ancient olive stands near Sagalassos (south-west Turkey) and reconstruction of the ancient agricultural landscape in two valleys. *Global Ecology and Biogeography* 12: 217–36. https://doi.org/10.1046/j.1466-822X.2003. 00014.x
- WATSON, A.M. 1983. Agricultural innovation in the Early Islamic World: the diffusion of crops and farming techniques, 700–1100. Cambridge: Cambridge University Press.
- WOODBRIDGE, J. et al. 2019. Pollen-inferred regional vegetation patterns and demographic change in

[©] The Author(s), 2025. Published by Cambridge University Press on behalf of Antiquity Publications Ltd

southern Anatolia through the Holocene. *The Holocene* 29: 728–41.

https://doi.org/10.1177/0959683619826635 XOPLAKI, E. *et al.* 2016. The Medieval Climate

Anomaly and Byzantium: a review of the evidence on climatic fluctuations, economic performance and societal change. *Quaternary Science Reviews* 136: 229-52.

https://doi.org/10.1016/j.quascirev.2015.10.004

ZOHARY, D., M. HOPF & E. WEISS. 2012. Domestication of plants in the Old World: the origin and spread of domesticated plants in Southwest Asia, Europe, and the Mediterranean Basin. Oxford: Oxford University Press.